

Reconstruction/Rehabilitation of Batumi №4 Public School (Autonomous Republic of Adjara)

Environmental and Social Screening Report and Environmental and Social Management Plan

WORLD BANK FINANCED INNOVATION, INCLUSION AND QUALITY PROJECT (GEORGIA 12Q PROJECT)

Tbilisi, Georgia

June 2023

Sub-project Description

The rehabilitation of Batumi №4 Public School is a sub-project (SP) to be undertaken under the Innovation, Inclusion and Quality Project (Georgia I2Q Project).

The SP is located in the Batumi city, in the Aleksandre Pushkin St. №63 (Cadastral code 05.28.14.011). The area of the territory is 5,643 m². The SP site can be accessed through the Al. Pushkin and 26 May streets. Distance from Tbilisi is about 370 km. The SP territory is under the State ownership. The nearest residential building to the school is approximately 10 m away.

According to the revised scheme of seismic regions of the territory of Georgia, the SP belongs to the 7-point seismic activity zone according to the MSK64 scale (Order of the Minister of Economic Development of Georgia No. 1-1/2284, October 7, 2009). Study of the structural integrity of the school building was carried out in November 2021. Recommendations on the need for building reinforcement informed development of the school rehabilitation design. In February 2023, the design passed expert examination by the accredited company Krizolit Plius LLC.

At present, 1,124 students are attending the school in two shifts; among them there are 32 pupils with special educational needs, the school serves about 650-700 local households, whose children study there. During construction works, all students (includes vulnerable groups and pupils with special education needs) will have the proper access to the study process. In case renovation activities have to be undertaken in parallel with the teaching process, the staff of the school and the children will be temporarily moved to Daba Khelvachauri village Ortabatumi Public school, distance from the SP is about 8 km.

At the early stage, after the rehabilitation school is selected, the school administration, together with the local resource center and parents, chooses the school where the educational process will be temporarily continues during the rehabilitation process. As mentioned above, during the construction works, the educational process will temporarily continue in the Daba Khelvachauri village Ortabatumi, the technical safety of the selected school is checked annually by the emergency management agency, and the school was selected according to the pre-estimated facility condition index. During the project's implementation stage, the local municipality will provide the transportation of students in coordination with the MES. The technical inspection and condition of vehicles must meet Georgian legislation. The Ministry of Education and Science (MES) and local municipality will ensure all temporary arrangements for teaching and transportation of students to the selected location; about 35-40 minibuses will be allocated during school rehabilitation period. The SP doesn't involve land acquisition or physical relocation. Nor will transportation for students to be arranged by the result in economic displacement (e.g., for formal or informal vendors). The existing school building is not adapted for people with disabilities or other special needs.

The school building consists of one main building and a stadium, which was built in 1967. The building is two-storey. The total area of the school building is 2,339 m²; the boiler is located in the school area. Electricity is supplied to the facility without interruption. The school is connected to the public potable water network. The sewage system is arranged and connected to the municipal sewage collection system.

The SP foresees the implementation of the following works:

- Preparatory works (fencing of the construction site, installation of temporary structures such as WCs, changing rooms for the workers, guard booth, storages for materials as well as household and hazardous waste disposal sites);
- Demolition of the existing boiler building and construction of the new one;
- Rehabilitation of the external engineering networks;
- Installation of fire alarm and firefighting systems;
- Rehabilitation of the existing stadium and pathway within the school territory;
- Adaptation of building for the needs of differently abled;

• Installation of water supply, heating, and electrical networks for the building and connection of school premises to the existing municipal network of potable water supply.

There are several trees and bushes in the yard of the school. According to new design, there is no necessity to cut the existing plants because the part of the territory allocated for rehabilitation of the existing stadium, pathway and a boiler, is free from trees. Due to construction works, 1,038 m³ of soil will be appeared, out of which 445 m³ is a topsoil. It will be It will be temporarily stored in the school territory (on the construction site) in accordance with the requirements stipulated of the technical regulations approved by the Resolution N424 of the Government of Georgia of December 31, 2013, on the Removal, Storage, Use, and Reclamation of Topsoil, after construction, topsoil will be fully used for project purposes, for school territory reclamation.

Environmental Screening and Classification of Subprojects

(A) IMPACT IDENTIFICATION

Does the sub-project have tangible impacton the environment?	The SP will have a modest negative environmental impact. The main impact will be related to the construction phase, which includes works for rehabilitation and reconstruction of the school building, demolition of the existing boiler building and construction of the new one, rehabilitation of the external engineering networks and installation of the new ones, landscaping of the school territory, rehabilitation of the entryway and construction of the pathways.
What are the significant beneficial and adverse environmental effectsof sub-project?	The expected negative environmental impact will have short-term character and will be typical for small-scale construction works in modified landscape: noise, dust, vibration, and emissions from the operation of construction machinery; generation of construction waste. The later impacts are related to the generation of waste from maintenance of the school which will be managed by the local municipality. The SP is located in the area with modified environment. Therefore, the impact will be
	transitory and insignificant (noise, emissions, construction waste, temporary disturbance of traffic and access, etc.). In operation, phase proper management of generated solid waste should be ensured to reduce impact on the environment.
May the sub-project have any significant impact on the local	The SP is expected to have a long-term positive social impact, as the local residents will be able to have access to the modern school, which will be also adapted to the people with disabilities.
communities and other affected people?	Ultimate goal of the SP is to improve the quality and conditions of education for children in Batumi city. Reconstruction of the school will bring immediate benefits to its users through improved learning spaces, playgrounds, everyday learning activities and in general infrastructure and living conditions. The long-term social impact will be beneficial, as local children and teachers in school will be provided with improved educational and working conditions, increased income of population during the implementation (employment of workers), and after the construction.
	The SP will create temporary and some permanent job opportunities for the local population (both men and women), as they could be employed during rehabilitation and maintenance. Availability of modern school in the community will allow more people (especially those having school age children) to stay in the Batumi city.

Negative impact is short term and limited to the construction site. It is related to the possible disturbance described above.

In case renovation activities have to be undertaken in parallel with the teaching process, an option of temporary moving the teaching process to Daba Klelvachauri villige Ortabatumi public school.

The SP envisages adaption of the school building to make available servicing of people with disabilities.

The SP doesn't envisage land take or resettlement, as well as economic displacement (for example, for formal or informal vendors).

(B) MITIGATION MEASURES

Were there any alternatives to thesub-project design considered?	As the SP envisages rehabilitation of the existing school building, alternatives regarding the SP design were not considered.
What types of mitigation measuresare proposed?	The expected negative impacts of the construction phase can be easily mitigated through proper management of construction activities. The contractor will be responsible for the waste disposal at the permitted location, use the quarry materials from the licensed quarries only or obtain materials only from licensed providers, prevent water and soil from pollution (fuel spills due to equipment failure, concrete spills etc.), avoid disturbance of population (noise, dust, emissions) through proper work/supplies scheduling, traffic management, and good maintenance of the construction machinery.
	Revision of vehicles will be required to ensure that there is no leakage of fuel and lubricating materials, all machinery will be maintained and operated such that all leaks and spills of materials will be minimized, the contractor will be required to organize and cover material storage areas. The material storage sites will be protected from washing outduring heavy rainfalls and flooding through covering by impermeable materials; car maintenance points will not be located within 50 m of any watercourse.
	During SP implementation, warning signs will be used, and traffic will be managed around the work sites.
	Community health and safety will be an issue during the construction phase as residential buildings are located near the project site. The contractor will be responsible for taking specific measures to mitigate the impact on locals, including informing the affected population on the upcoming works and any temporary disruptions of municipal services, limiting working hours to daytime, limiting the speed of moving construction vehicles & machinery, minimizing noise & dust emissions, etc.
	In case renovation activities have to be undertaken in parallel with the teaching process, the staff of the school and the children will be temporarily moved Daba Klelvachauri villige Ortabatumis. The Ministry of Education and Science (MES) and local municipality will ensure all temporary arrangements for teaching and transportation of students to the selected location.
	No major hazards are expected during the renovation works, as long as proper construction practices and safety procedures are applied. School rehabilitation activities will be undertaken preferably during summer months (non-operation period for school) to minimize hindering the teaching process and to eliminate the risk of accidents involving children.
	There are grass cover and topsoil layer on designing territory. Due to works, 445 m ³ of topsoil will be appeared. The revealed topsoil will be fully re-used for the landscaping. Before commencing the soil works, cleaning of designing territory from grass-type plants, topsoil will be removed and temporary stored.

What lessons from theprevious similar projects have been incorporated into the sub-project design? MDF has a broad experience in the implementation of reconstruction / rehabilitation for medium and large-scale buildings (including public schools and kindergartens) roads and streets financed by various donor organizations. Based on lessons learned from previous similar projects, design envisages not only the rehabilitation of the school, but also the improvement of heating, ventilation and fire control system, hot water supply, lighting systems and reference energy saving potential, implementation of energy efficiency improvement measures.

The infrastructure of the school will be adapted for receiving and servicing of people with disabilities.

Have concerned communities been involved and have their interests and knowledge been adequately taken intoconsideration in sub- project preparation?

The SP has been developed by the MES, together with local resource center, as a response to the current situation.

ESMP drafted for the SP will be made available for the beneficiaries and other interested parties and will be discussed in a consultation meeting.

Information about the public consultation meeting will be announced both on the official websites of the MDF and MES, as well as on the information boards of the school and the local municipality building.

The public discussion will be organized by MDF and MES. The public discussion will be attended by all the interested parties, including parents of the school students. Information about the exact time and place of the public consultation meeting will be announced at least 10 days before.

In case a lockdown is introduced due to COVID or other infectious disease breakdown, conducting of a virtual consultation may be required and the details of that will be worked out in a due time.

(C) CATEGORIZATION AND CONCLUSION

1.	Subproject is declined	
2.	Subproject is accepted	

Subproject preparation requires:

- Completion of the Environmental and Social Management Checklist for Small Construction and Rehabilitation Activities
- Environmental and Social Review, including development of Environmental and Social Management Plan

Social and Cultural Resource Screening of SP

	Social safeguards screening information	Yes	No				
1	Is the information related to the affiliation, ownership, and land use						
	statusof the sub-project site available and verifiable? (The screening	Х					
	cannot be						
	completed until this is available)						
2	Will the sub-project reduce people's access to their economic resources,						
	such as land, pasture, water, public services, sites of common public use or		X				
	other resources that they depend on?						
3	Will the sub-project result in resettlement of individuals or families or						
	require the acquisition of land (public or private, temporarily or		X				
	permanently) for its development?						
4	Will the project result in the temporary or permanent loss of crops, fruit						
	trees and household infra-structure (such as ancillary facilities, fence, canal,		X				
	granaries, outside toilets and kitchens, etc.)?						
If a	If answer to any above question (except question 1) is "Yes", then OP/BP 4.12 Involuntary Resettlement						
is a	pplicable and mitigation measures should follow this OP/BP 4.12 and the reset	tlement Po	licy				
Fra	mework						
	Cultural resources safeguard screening information	Yes	No				
5	Will the project require excavation near any historical, archaeological or		Х				
	cultural heritage site?						
If a	If answer to question 5 is "Yes", then OP/BP 4.11 Physical Cultural Resources is applicable and possible						
cha	chance finds must be handled in accordance with OP/BP and relevant procedures provided in the						
Env	Environmental and Social Management Framework.						

Environmental and Social Management Plan

PART A: GENERAL PROJECT AND SITE INFORMATION

INSTITUTIONAL & ADMIN	ISTRATIVE			
Country	Georgia			
Project title	INNOVATION, INCLUSION AND QUALITY PROJECT (GEORGIA 12Q PROJECT)			
Sub-Project title	Reconstruction/Rehabilitation of Batumi №4 Public School			
Scope of site-specific activity	The rehabilitation of Batumi №4 Public School is a sub-project (SP) to be undertaken under the Innovation, Inclusion and Quality Project (Georgia I2Q Project).			
	The SP is located in the Batumi city, in the Aleksandre Pushkin St. №63 (Cadastral code 05.28.14.011). The area of the territory is 5,643 m². The SP site can be accessed through the Al. Pushkin and 26 May streets. Distance from Tbilisi is about 370 km. The SP territory is under the State ownership. The nearest residential building to the school is approximately 10 m away.			
	According to the revised scheme of seismic regions of the territory of Georgia, the SP belongs to the 7-point seismic activity zone according to the MSK64 scale (Order of the Minister of Economic Development of Georgia No. 1-1/2284, October 7, 2009). Study of the structural integrity of the school building was carried out in November 2021. Recommendations on the need for building reinforcement informed development of the school rehabilitation design. In February 2023, the design passed expert examination by the accredited company Krizolit Plius LLC.			
	At present, 1,124 students are attending the school in two shifts; among them there are 32 pupils with special educational needs, the school serves about 650-700 local households, whose children study there. During construction works, all students (includes vulnerable groups and pupils with special education needs) will have the proper access to the study process. In case renovation activities have to be undertaken in parallel with the teaching process, the staff of the school and the children will be temporarily moved to Daba Khelvachauri village Ortabatumi Public school, distance from the SP is about 8 km.			
	At the early stage, after the rehabilitation school is selected, the school administration, together with the local resource center and parents, chooses the school where the educational process will be temporarily continues during the rehabilitation process. As mentioned above, during the construction works, the educational process will temporarily continue in the Daba Khelvachauri village Ortabatumi, the technical safety of the selected school is checked annually by the emergency management agency, and the school was selected according to the preestimated facility condition index. During the project's implementation stage, the local municipality will provide the transportation of students in coordination with the MES. The technical inspection and condition of vehicles must meet Georgian legislation. The Ministry of Education and Science (MES) and local municipality will ensure all temporary arrangements for teaching and transportation of students to the selected location; about 35-40 minibuses will be allocated during school rehabilitation period. The SP doesn't involve land acquisition or physical relocation. Nor will transportation for students to be arranged by the result in economic displacement (e.g., for formal or informal vendors). The existing school building is			

not adapted for people with disabilities or other special needs.

The school building consists of one main building and a stadium, which was built in 1967. The building is two- storey. The total area of the school building is 2,339 m²; the boiler is located in the school area. Electricity is supplied to the facility without interruption. The school is connected to the public potable water network. The sewage system is arranged and connected to the municipal sewage collection system.

The SP foresees the implementation of the following works:

- Preparatory works (fencing of the construction site, installation of temporary structures such as WCs, changing rooms for the workers, guard booth, storages for materials as well as household and hazardous waste disposal sites);
- Demolition of the existing boiler building and construction of the new one;
- Rehabilitation of the external engineering networks;
- Installation of fire alarm and firefighting systems;
- Rehabilitation of the existing stadium and pathway within the school territory;
- Adaptation of building for the needs of differently abled;
- Installation of water supply, heating, and electrical networks for the building and connection of school premises to the existing municipal network of potable water supply.

There are several trees and bushes in the yard of the school. According to new design, there is no necessity to cut the existing plants because the part of the territory allocated for rehabilitation of the existing stadium, pathway and a boiler, is free from trees. Due to construction works, 1,038 m³ of soil will be appeared, out of which 445 m³ is a topsoil. It will be It will be temporarily stored in the school territory (on the construction site) in accordance with the requirements stipulated of the technical regulations approved by the Resolution N424 of the Government of Georgia of December 31, 2013, on the Removal, Storage, Use, and Reclamation of Topsoil, after construction, topsoil will be fully used for project purposes, for school territory reclamation.

Institutional	Task Team Leader Saf		feguards Specialists:	
arrangements (WB)	Shiro Nakata		Darejan Kapanadze – Environment	
			Da	ivit Jijelava <i>– Social</i>
Implementation	Implementing entity:	Works	supervisor:	Works contractor:
arrangements	Municipal	Company Eptisa		TBD
(Borrower)	Development Fund of	Servicios de Ingenieria		
	Georgia	S.L. Spain		
SITE DESCRIPTION				
Name of institution	Batumi No.4 Public school			
whose premises are to				
be rehabilitated				
Address and site	City Batumi			
location of institution	Tel:278317			
whose premises are to	Email: batumi4@mes.gov.ge			

be rehabilitated	
Who owns the land?	The land plot is under the State ownership
Who uses the land	
(formal/informal)?	
Description of physical and natural environment, and of the socio-economic	The Autonomous Republic of Adjara is an historical, geographic and political-administrative region of Georgia. The status of the Autonomous Republic is defined by the Law of Georgia on Adjara and the new constitution of Adjara.
context around the site	Adjara is subdivided into six administrative units namely: City of Batumi, Keda, District, Kobuleti District, Khelvachauri District, Shuakhevi District, and Khulo District.
	Batumi is the most populated city, with a population of approximately 122,000.
	The climatic conditions typical to the Kolkheti Valley prevail in the given area. The little altitude of the area, its near location to the warm Black Sea and the frequency of humid air masses penetrating from the west in all seasons of the year contribute to a humid subtropical climate.
	The Study Area is highly influenced by the Black Sea, and therefore, winter is warm, and summer is relatively cool here. In addition, no direct penetration of the cold northern air masses is possible, as the Caucasian Mountains serve as a natural obstacle for them.
	In a geomorphological respect, the study area is included in the region of Adjara-Trialeti mountain system of the Lesser Caucasioni occupying hilly and seaside zones called Adjara-Guria piedmont in the south-western area of the region. Its geomorphological nature was totally formed on the general background of the alternating -sign tectonic movements of the Late Apline orogenetic cycle and active course of erosive denudation
	processes. The morphometric ridges of different hypsometric heights and directions with numerous branches, deep narrow gorges, basins, hills, denudation and marine-accumulative plains developed here form a multispectral mosaic landscape. It should be noted that the alternating-sign tectonic movements of the late orogenetic stage continue to present. This is clearly evidenced by the morphological structures with flattened denudation surfaces located at different hypsometric levels, terrace steps and thick accumulative plains (Kobuleti, Kakhaberi Plains, etc.). This is also proved by the alluvial deposits with the thickness of over 40-60 m deposited in the beds of the rivers Ajaristskali and Chorokhi.
	In case renovation activities have to be undertaken in parallel with the teaching process, the staff of the school and the children will be temporarily moved to Daba Klelvachauri villige Ortabatumi public School. MES will ensure all temporary arrangements for teaching and transportation of students to the selected location.
Locations and distance for material sourcing, especially aggregates, water, stones? LEGISLATION	The nearest legal landfill for non-hazardous waste near the SP area is approximately 8 km away located in Batumi city. Distance to the nearest licensed borrow pit on the river Natanebi near the village Meria is approximately 50 km away from the SP.

National & local legislation & permits that apply to project activity

I2Q Project implemented in accordance with the World Bank's safeguard policy OP/BP 4.01 - Environmental Assessment. Based on this policy, present subproject is classified as environmental category "B" and the present ESMP is developed for rehabilitation works. According to the principles of OP/BP 4.01 and Environmental and Social Management Framework (ESMF) of I2Q Project.

Under the Georgian legislation, School rehabilitation does not require assessment of an environmental impact and issuance of an Environmental Decision. However, with the national regulation system:

- (i) Construction materials must be obtained from licensed providers,
- (ii) If the Contractor wants to open a quarry, an appropriate license must be obtained from the National Agency of Minerals Resources under the Ministry of Economy and Sustainable Development;
- (iii) Suppose over 200 tons of non-hazardous waste or over 1000 tons of inert materials or over 120 kg of hazardous waste is generated annually due to the contractor's activities. In that case, the contractor shall prepare and obtain approval of the Ministry of Environmental Protection and Agriculture (MoEPA) on the Waste Management Plan, prepare the report on waste inventory, and appoint an environmental manager, whose identity information should be submitted to the MoEPA following the requirements of the Waste Management Code.
- (iv) Construction waste should be disposed at the official landfill based on the agreement with the Solid Waste Management Company or placed at the preselected site officially agreed with local self-government
- (v) The topsoil shall be removed and stored in accordance with the requirements stipulated in the Resolution N424 of the Government of Georgia of December 31, 2013, on the Removal, Storage, Use, and Reclamation of Topsoil.

GRIEVANCE REDRESS MECHANISM

A grievance redress mechanism (GRM) will be available to allow project-affected people (PAP) appealing any action or decision on which they disagree.

PAPs will be informed about the available GRM during public consultations and through distributing of brochures prior to commencement of works. In addition, an announcement with relevant information will be displayed on the information boards in the lobbies of buildings of local municipality. APs will be fully informed of their rights and of the procedures for addressing complaints either verbally or in writing during precontraction, construction, and operation periods. Care will always be taken to prevent grievances rather than going through a redress process.

Received grievances will be lodged to the Ministry of Education and Science of Georgia (MES) and to the MDF. As for grievance monitoring MES and MDF registers, all received compliances, comments, and how the compliance will be addressed. During public consultations, the local population will be informed about the grievance redress process and received information about contact persons.

The contact person from the MES is Marine Zhvania (Tel: +995 577 27 88 41, marina.zhvania@iiq.gov.ge, 0102 Tbilisi, Dimitri Uznadze N 52);

The contact person from the MDF is David Arsenashvili (Tel: +599 019 183, feedback@mdf.org.ge, 150 Davit

Aghmashenebeli ave., 4th floor, 0112 Tbilisi, Georgia)

PUBLIC CONSULTATION

Identify when / where the public consultation process will take place

Information about the public consultation meeting will be announced both on the official websites of the MDF and MES, as well as on the information boards of the school and local municipality building.

The public discussion will be organized by MDF and MES. The public discussion will be attended by all interested parties, including parents of the school students. Information about the exact time and place of the public consultation meeting will be announced at least 10 days before.

In case a lockdown is introduced due to COVID or other infectious disease breakdown, conducting of a virtual consultation may be required and the details of that will be worked out in a due time.

Records of the public consultation process will be attached to the present ESMP.

ATTACHMENTS

Attachment 1: Ortho Photo

Attachment 2: General Plan

Attachment 3: Topo Plan

Attachment 4: Cadastral Information

Attachment 5: Cadastral Plan Attachment 6: Site photos

Attachment 7: Design drawings (3D visualization etc.)

Attachment 8: Minutes of public consultation on the draft ESMP (to be provided by MDF)

Attachment 9: Agreements/licenses (to be provided by contractor)

PART B: SAFEGUARDS INFORMATION

ENVIRONMENTAL /SOCI	ENVIRONMENTAL /SOCIAL SCREENING						
Will the site activity	Activity/Issue	Status	Triggered Actions				
include/involve	1. Rehabilitation	Yes [] No	If yes, see Section A below				
any of the following?	2. New construction	[] Yes No	If yes, see Section A below				
	Individual wastewater treatment system	[] Yes No	If yes, see Section B below				
	4. Historic building(s) and districts	[] Yes No	If yes, see Section C below				
	5. Acquisition of land ¹	[] Yes No	If yes, see Section D below				
	6. Impacts on land and property use	[] Yes No	If yes, see Section E below				
	7. Hazardous or toxic materials ²	[] Yes No	If yes, see Section F below				
	8. Impacts on forests and/or protected areas	[] Yes No	If yes, see Section G below				
	9. Handling / management of medical waste	[] Yes No	If yes, see Section H below				
	10. Traffic and pedestrian safety	Yes [] No	If yes, see Section I below				
	11. Community and labor health and safety	Yes [] No	If yes, see Section J below				

¹ Land acquisitions includes displacement of people, change of livelihood encroachment on private property this is to land that is purchased/transferred and affects people who are living and/or squatters and/or operate a business (kiosks) on land that is being acquired.

² Toxic / hazardous material includes but is not limited to asbestos, lead-containing and other toxic paints, noxious solvents, etc.

PART C: MITIGATION MEASURES

ACTIVITY	PARAMETER	MITIGATION MEASURES CHECKLIST
0. General Conditions	Notification and Worker Safety	 (a) Obtain all legally required permits for construction, extraction, natural construction materials, disposal of waste, and others as relevant. (b) Ensure the supply of personal protective equipment to stall and personnel following good international practice (always hardhats, as needed masks and safety glasses, harnesses, and safety boots), and control its use. (c) Signpost worksites to inform workers of key rules and regulations to follow. (d) Put up information on the company undertaking works at each worksite and provide contact information. (e) Workers' PPE will comply with international good practice (always hardhats, as needed masks and safety glasses, harnesses and safety boots).
	Air Quality	 (a) Keep demolition debris in a controlled area and spray with water to reduce debris dust. (b) Suppress during pneumatic drilling/wall destruction by ongoing water spraying and/or installing dust screen enclosures at the site. (c) Keep the surrounding environment (sidewalks, roads) free of debris to minimize dust. (d) There will be no open burning of construction / waste material at the site. (e) There will be no excessive idling of construction vehicles at sites. (f) Truck loads should be confinement and protected with lining.
A. General Rehabilitation and /or Construction	Noise	 (a) Limit construction noise to daytime working hours. (b) During operations, the engine covers of generators, close air compressors, and other powered mechanical equipment, and place equipment as far away from residential areas as possible. (c) The maximum allowed speed should be restricted.
Activities	Water Quality	 (a) Establish appropriate erosion and sediment control measures such as hay bales and/or silt fences to prevent sediment from moving off-site and causing excessive turbidity in nearby streams and rivers. (b) Wash construction vehicles and machinery only in designated areas where runoff will not pollute natural surface water bodies; (c) Lubricants, fuel and solvents should be stored and used for servicing machinery exclusively in the designated sites, with adequate lining of the ground and confinement of possible operation and emergency spills. Spill containment materials (sorbents, sand, sawing, chips etc.) should be available on construction site.

T	
	(a) Minimize the amount of generated waste to the extent possible.(b) Separate various types of generated waste and re-use / recycle relevant types of waste to the possible extent.(c) Allocate sites for temporary on-site storage of various types of waste. Do not allow the
M/	
Waste management	accumulation of excessive amounts of waste on-site.
	(d) Obtain formal arrangements with municipal authorities to dispose of household waste and
	final placement of excess material (inert construction waste).
	(e) Make timely arrangements for the disposal or hand-over of hazardous waste to licensed companies.
	(f) Use existing plants, quarries, or borrow pits with appropriate official approval or valid operating license.
	(g) Obtain licenses for any new quarries and/or borrowing areas if their operation is required.
Material supply	(h) Reinstate used sections of quarries and/or borrowing areas as extraction proceeds on or
	properly closed quarries if extraction completed and license expired.
	(i) Haul materials in off-peak traffic hours.
	(j) Place speed regulating, diverting, and warning signs for traffic as appropriate.
	(a) Topsoil should be stripped before starting of earthworks.
	(b) Proper topsoil storage practice should be applied to ensure to maintain physical-chemical and
	biological activity of the soil; Temporary protective silt fencing should be erected to avoid erosion (wash down).
	(c) Stored topsoil should be used for reinstatement and landscaping.
	(d) Topsoil from the sites, which will not be reinstated to the initial conditions will be distributed carefully on the surrounding area.
Earthworks	(e) Topsoil will be reinstated separately from subsoil, with care taken to avoid mixing of the materials. The topsoil reinstatement will be sufficient to restore the fertile depth to the initial conditions as judged by the topsoil strip during visual observation and comparison of the
	reinstated site and adjacent land. When replacing the topsoil Contractor will program the works such that the areas furthest away from the stockpiles are reinstated first with reinstatement getting progressively closer to the stockpiles, thus reducing the number of
	vehicle movements over the reinstated topsoil. The reinstated topsoil will then be harrowed,
	where practical, to protect the stability and promote vegetative growth.
	(f) In case chance find is encountered in the course of earth works, the contractor must immediately stop any physical activity on site and informs the MDF. The MDF promptly notifies the Ministry of Culture and Manument Protection, which takes ever responsibility for the
	the Ministry of Culture and Monument Protection, which takes over responsibility for the

		following course of action. Works may resume only upon receipt of written permission from the Ministry of Culture and Monument Protection.
J. Community and labor health and safety	Public relationship management	 (a) Assign a local liaison person within the Contractor's team to communicate with and receive requests/ complaints from the local population. (b) Consult local communities to identify and proactively manage potential conflicts between an external workforce and local people. (c) Raise local community awareness about sexually transmitted disease risks associated with an external workforce and include local communities in awareness activities. (d) Inform the population about construction and work schedules, interruption of services, traffic detour routes and provisional bus routes, blasting, and demolition, as appropriate. (e) Limit construction activities at night. When necessary, ensure that night work is carefully scheduled, and the community is adequately informed about taking essential measures. (f) At least five days in advance of any service interruption (including water, electricity, telephone, bus routes), advise the community through postings at the worksite, at bus stops, and in affected homes/businesses. (g) Address concerns raised through Grievance Redress Mechanism established by the Employer within the designated timeline within the scope of Contractor's liability. (h) To the extent possible, do not locate work camps close to local communities. (i) Undertake siting and operation of worker camps in consultation with neighboring communities.
	Labor management	 (a) Recruit unskilled or semi-skilled workers from local communities to the extent possible. Where and when feasible, worker skills training should be provided to enhance the participation of local people. (b) Provide adequate lavatory facilities (toilets and washing areas) in the worksite with sufficient supplies of hot and cold running water, soap, and hand drying devices. A temporary septic tank system should be established for any residential labor camp without causing pollution of nearby watercourses. (c) Raise awareness of workers on overall relationship management with the local population, establish the code of conduct in line with international practice and strictly enforce them, including the dismissal of workers and financial penalties of adequate scale. (d) Immediately notify supervision engineer and employer on any worksite accidents causing tangible damage to human or environmental health.

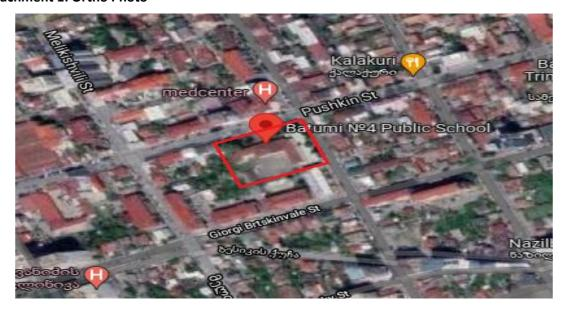
PART D: MONITORING PLAN

Activity	What (Is the parameter to be monitored?)	Where (Is the parameter to be monitored?)	How (Is the parameter to be monitored?)	When (Define the frequency / or continuous?)	Why (Is the parameter being monitored?)	Who (Is responsible for monitoring?)
	•	CON	ISTRUCTION PHASE			
Supply with construction materials Transportation of construction materials and waste Movement of construction machinery	Purchase of construction materials from the officially registered suppliers Vehicles and machinery are kept in standard technical condition; Truck loads are confined and protected with lining; Established hours and routes	In the supplier's office or warehouse Construction site	Verification of documents Inspection	During the conclusion of the supply contracts Unannounced inspections during work hours and beyond	To ensure technical reliability and safety of infrastructure Limit pollution of soil and air from emissions; Limit nuisance to local communities from noise and vibration; Minimize traffic	MDF, Construction supervisor MDF, Construction supervisor, Traffic Police
<u> </u>	of transportation are respected				disruption.	
Earthworks	Temporary storage of excavated material in the pre-defined and agreed upon locations; Backfilling of the excavated material and/or its disposal to the formally designated locations; In case of chance finds immediate suspension of works, notification of the Ministry of Culture and Monument Protection, and resumption of works exclusively upon formal consent of the Ministry. Topsoil is striped before starting of the earthworks; Proper topsoil storage practice is applied; Temporary protective silt fencing is erected; Striped topsoil is used for	Construction site	Inspection	In the course of earth works;	Prevent pollution of the construction site and its surroundings with construction waste; Prevent damage and loss of physical cultural resources; Prevent topsoil losses.	MDF, Construction supervisor

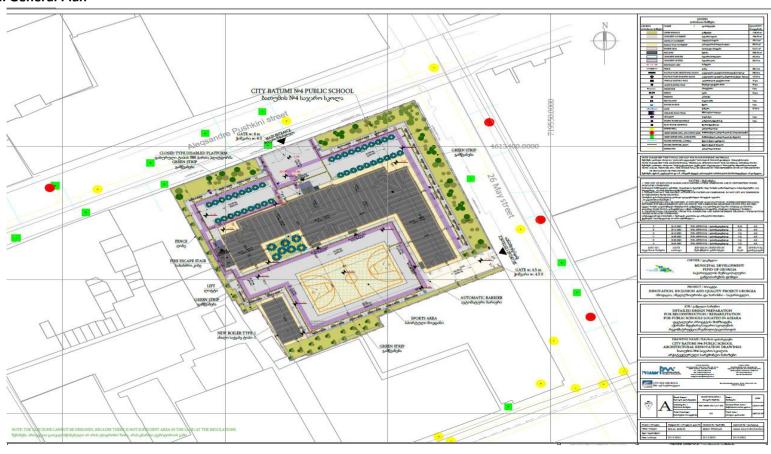
	reinstatement and landscaping.					
Sourcing of the natural construction material	Purchase of material from the existing suppliers if feasible; Obtaining of extraction license by the works contract and strict compliance with the license conditions; Terracing of the borrow area, backfilling to the exploited areas of the borrow site, and landscape harmonization; Excavation of river gravel and sand from outside of the water stream, arrangement of protective barriers of gravel between excavation area and the water stream, and no entry of machinery into the water stream.	Borrowing areas	Inspection of documents Inspection of works	In the course of material extraction	Limiting erosion of slopes and degradation of ecosystems and landscapes; Limiting erosion of riverbanks, water pollution with suspended particles, and disruption of aquatic life.	MDF, Construction supervisor
Generation of construction waste	The temporary storage of construction waste in specially allocated areas; Timely disposal of waste to the formally designated locations	Construction site; Waste disposal site	Inspection	Periodically during construction and upon complaints	Prevent pollution of the construction site and nearby area with solid waste	MDF, Construction supervisor
Traffic disruption and limitation of pedestrian access	Installation of traffic limitation/diversion signage; Storage of construction materials and temporary placement of construction waste in a way preventing congestion of access roads	At and around the construction site	Inspection	In the course of construction works	Prevent traffic accidents; Limit nuisance to residents	MDF, Construction supervisor
Workers' health and safety	Provision of uniforms and safety gear to workers; Provision of potable water and lavatories for men and women at worksite; Informing of workers and personnel on the personal	Construction site	Inspection	Unannounced inspections in the course of work	The limited occurrence of on-the-job accidents and emergencies	MDF, Construction supervisor

Works within settlement	safety rules and instructions for operating machinery/equipment, and strict compliance with these rules/instructions; Adoption and adherence to plan for preventing spread of COVID-19 infection and action in response to the possible outbreak. Informing affecting population on the upcoming works and any temporary disruptions of municipal service provision that may occur during works; Observance of the established working hours during daytime, minimizing noise and dust emissions, limiting speed of moving construction vehicles and	Construction site	Inspection	Recurrent	Ensure the safety of residents and minimize nuisance	MDF, Construction supervisor				
	machinery.									
	OPERATION PHASE									
Generation of waste	Proper management of solid	Municipal area	Inspection	Throughout operation	Prevent pollution with	MES				
from maintenance of	waste			of the school	solid waste	0				
rehabilitated school	waste			or the sensor	Jona Waste					

Attachment 1: Ortho Photo



Attachment 2: General Plan



Attachment 3: Topo Plan



Attachment 4: Cadastral Information

anima (yahnaga fininganak) kapangakapina yanga N 05.28.14.011

ამონაწერი საჯარო რეესტრიდან

განცხადების რეგისტრაცია N 882021759981 - 08/09/2021 13:10:14

მომზადების თარიღი 08/09/2021 15:22:14

საკუთრების განყოფილება

გონა სექტორი ბათუმი სექტორი 28 05 28

კვარტალი ნაკვეთი მისამართი: ქალაქი ბათუმი , ქუჩა პუშკინი , N 63

ნაკვეთის საკუთრების ტიპი: საკუთრება ნაკვეთის დანიშნულება: არასასოფლო სამეურნეო დაზუსტებული ფართობი: 5643.00 კვ.მ. ნაკვეთის წინა ნომერი:05.08.14.007; შენობა-ნაგებობ(ებ)ის საერთო ფართი:2111.00

მესაკუთრის განყოფილება

განცხადების რეგისტრაცია : ნომერი 052006004639 , თარიღი 22/06/2006

უფლების დამადასტურებელი დოკუშენტი:

მომართვა N01-22/1743 , დამოწმების თარიღი:20/06/2006 , აჭარის ავტონომიური რესპუბლიკის ფინანსთა და ეკონომიკის სამინისტრო

მესაკუთრეები: სახელმწიფო

მესაკუთრე: სახელმწიფო

აღნერა:

იპოთეკა

ხაგადახახადო გირავნობა:

რეგისტრირებული არ არის

სარგებლობა

განცხადების მოსარგებლე: სხიპ ქ.ბათუმის N 4 საქარო სკოლა; ნომერი საგანიანიშ 0 თ. მ მინის ნაციით 2111 0 თ. მ შინის

ზომერი 882011536597 საგის:5643.0 კვ. შ მინის ზაკვეთი 2111.0 კვ. ა აკი საგანი:5643.0 კვ. შ მინის ზაკვეთი 2111.0 კვ. ა აკი მომართვა N 01-10/2790, დამონშების თარილი03/08/2011, ა.ა.რ-ის ფინანსთა და ეკონომიკის ხამინისტრო

უფლების რეგისტრაცია: თარიღი 08/11/2011

ვალდებულება

რეგისტრირებული არ არის

მოვალეთა რეესტრი:

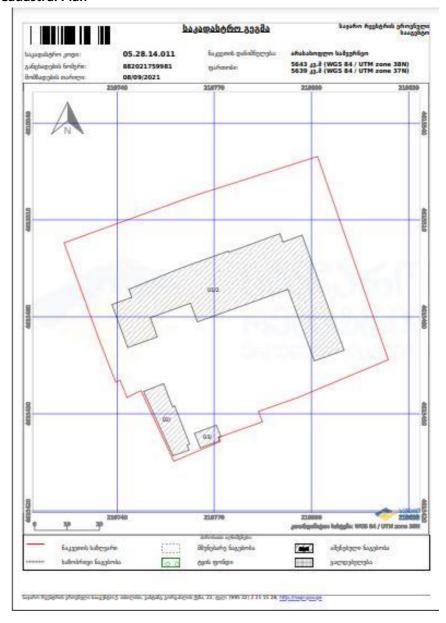
რეგისტრირებული არ არის

"ფინიკური პირის მიერ 2 ნლამდე ვადით საკლრებაში არსებელი მატერიალური აქტივის რეალიზაციისას, აგრეთვე საგადასახადო წლის განმავლობაში 1000 ლარის ან მეტი ღორებულების ქონების სამუქრად მიღებისას საშემოსავლო გადასახადი გადახდას ექვეშდებარება სააგაგაბის 1000 ლარის ან მეტი ლარებულების ქონების სამუქრად მიღებისას სამუმოსავლო გარებას და გადახდას ექვეშდებარება სააგაგაბის წლის მომეგების დების საგადასასადო ირგანოს, აღნიშნელი გალდებულების შეუბრულებლობა ნარმოადგენს საგადასასადო სამართალდარღვედას, რაცი ინევზ პასებისმების საქანთველობა საგადასასადო ოდებების საგადასასადო სამართალდარღვედას, რაცი ინევზ აბსებისმების საგადასასადო კოდების საგადასასადო სამართალდარღვედას, რაცი ინევზ და და და გამართალდარდებას, რაცი ინევზ აბსების საქანთველობას საგადასასადო ინებების საგადასასადობის საგადასასადობის საგადასასადობის გადამონება შებაბლებელია საკანის ინების მიღება შებაბლებელია ექანთვების საზალებეს მიდა მებაბლებელია ექანთვების მიდება მებაბლებელია ავანობადა გადანის საზალებეს და სააგაცხადი სამანაცხადი ავანაცხადი ვებ-გვერდზე:

- ამონაცნების მიდება მებაბლებელია ავანობის სახლებას საზალებას საზალებეს ან პარადად შეაცხეთ განაცხადი ვებ-გვერდზე:

- ამონაცნების მიდება მებაბლებელია აუმატის სახლის ცხელ ხამზე 2 405405;


Attachment 5: Cadastral Plan



Attachment 6: Site photos



Attachment 7: Design drawings (3D visualization etc.)











RENDER 4



NORS 5

RINDER 7





