

Reconstruction/Rehabilitation of Naruja Public School

(Ozurgeti Municipality)

Environmental and Social Screening Report and

Environmental and Social Management Plan

WORLD BANK FINANCED INNOVATION, INCLUSION AND QUALITY PROJECT (GEORGIA 12Q PROJECT)

Tbilisi, Georgia

June 2023

Sub-project Description

Rehabilitation Project of the village Naruja Public School in Ozurgeti Municipality is one of the sub-projects (SP) to be undertaken under the Innovation, Inclusion, and Quality Project (Georgia I2Q Project).

The SP is located in the village Naruja (Cadastral code 26.27.07.064), the area of the territory is 7,540 m². The rehabilitation territory is under the State ownership. The nearest residential building to the school is approximately 40 m away.

In accordance with the revised scheme of seismic regions of the territory of Georgia, the SP site falls in the 8point seismic activity zone according to the MSK64 scale (Order of the Minister of Economic Development of Georgia No. 1-1/2284, October 7, 2009). Study of the structural integrity of the school building was carried out in November 2021. Recommendations on the need for building reinforcement informed development of the school rehabilitation design. In February 2023, the design passed expert examination by the accredited company KrizoliT Plius LLC.

At present, 467 students are attending the school in one shift; among them there are 6 pupils with special educational needs, the school serves about 250-300 local households, whose children study there. During construction works, all students (includes vulnerable groups and pupils with special education needs) will have the proper access to the studding process. In case renovation activities have to be undertaken in parallel with the teaching process, the staff of the school and the children will be temporarily moved to Ozurgeti municipality, Daba Laituris Public school, distance from the SP is about 6 km.

At the early stage, after the rehabilitation school is selected, the school administration, together with the local resource center and parents, chooses the school where the educational process will be temporarily continues during the rehabilitation process. As mentioned above, during the construction works, the educational process will temporarily continue in the Ozurgeti municipality, Daba Laituris Public, the technical safety of the selected school is checked annually by the emergency management agency, and the school was selected according to the pre-estimated facility condition index. During the project's implementation stage, the local municipality will provide the transportation of students in coordination with the MES. The technical inspection and condition of vehicles must meet Georgian legislation. The Ministry of Education and Science (MES) and local municipality will ensure all temporary arrangements for teaching and transportation of students to the selected location, 20-25 minibuses will be allocated during school rehabilitation period. The SP doesn't involve land acquisition or physical relocation. Nor will transportation for students to be arranged by the result in economic displacement (e.g., for formal or informal vendors). The existing school building is not adapted for people with disabilities or other special needs.

Electricity is supplied to the facility without interruption; the school is connected to the public potable water network. As for the disposal of local wastewater, village Naruja population uses simple earth or concrete pits, which serve as septic. These facilities are located underground and do not cause insanitariness and environmental pollution.

The SP foresees the implementation of the following works:

- Preparatory works (fencing of the construction site, installation of temporary structures such as WCs, changing rooms for the workers, guard booth, storages for materials as well as household and hazardous waste disposal sites);
- Demolition of the existing boiler building and construction of the new one;
- Construction of the new stadium and rehabilitation the pathway within the SP territory;
- Rehabilitation of the external engineering networks and installation of the new ones;
- Installation of fire alarm and firefighting systems;
- Adaptation of building for the needs of differently abled;
- Installation of water supply, heating, ventilation and electrical networks for the building and

connection of the school building to the existing municipal network of water supply.

- Arrangement of wastewater biological treatment device/unit;
- Upgrade of the territory around school building.

There are several trees in the school yard. According to new design, there is no necessity to cut the existing plants because part of the territory allocated for the construction of the new stadium is free from trees.

Due to construction works, 517 m³ topsoil will be generated. It will be temporarily stored in the school territory (on the construction site) in accordance with the requirements stipulated of the technical regulations approved by the Resolution N424 of the Government of Georgia of December 31, 2013, on the Removal, Storage, Use, and Reclamation of Topsoil, after construction, topsoil will be fully used for project purposes, for school territory reclamation.

Environmental Screening and Classification of Subprojects

(A) IMPACT IDENTIFICATION

	The SP will have a modest negative environmental impact.
Does the sub-project have tangible impacton the environment?	The main impact will be related to the construction phase, which includes works for rehabilitation and reconstruction of the school building, demolition of the existing boiler building and construction of the new one, rehabilitation of the external engineering networks and installation of the new ones, landscaping of the school territory, rehabilitation of the entryway and construction of the pathways.
What are the significant	The expected negative environmental impact will have short-term character and will be typical for small-scale construction works in modified landscape: noise, dust, vibration, and emissions from the operation of construction machinery; generation of construction waste. The later impacts are related to the generation of waste from maintenance of the school which will be managed by the local municipality.
beneficial and adverse environmental effectsof sub-project?	The SP is located in the area with modified environment. Therefore, the impact will be transitory and insignificant (noise, emissions, construction waste, temporary disturbance of traffic and access, etc.).
	In operation, phase proper management of generated solid waste should be ensured to reduce impact on the environment.
	The SP is expected to have a long-term positive social impact, as the local residents will be able to have access to the modern school, which will be also adapted to the people with disabilities.
May the cub project	Ultimate goal of the SP is to improve the quality and conditions of education for children in Ozurgeti Municipality. Reconstruction of the school will bring immediate benefits to its users through improved learning spaces, playgrounds, everyday learning activities and in general infrastructure and living conditions. The long-term social impact will be beneficial, as local children and teachers in school will be provided with improved educational and working conditions, increased income of population during the implementation (employment of workers), and after the construction.
May the sub-project have any significant impact on the local communities and other affected people?	The SP will create temporary and some permanent job opportunities for the local population (both men and women), as they could be employed during rehabilitation and maintenance. Availability of modern school in the community will allow more people (especially those having school age children) to stay in the Vilige Naruja.
	Negative impact is short term and limited to the construction site. It is related to the possible disturbance described above.
	In case renovation activities have to be undertaken in parallel with the teaching process, an option of temporary moving the teaching process to Ozurgeti municipality, Daba Laituris Public school.
	The SP envisages adaption of the school building to make available servicing of people with disabilities.
	The SP doesn't envisage land take or resettlement, as well as economic displacement (for example, for formal or informal vendors).

(B) MITIGATION MEASURES

Were there any	
alternatives to the	As the SP envisages rehabilitation of the existing school building, alternatives
sub-project design	regarding the SP design were not considered.
considered?	
	The expected negative impacts of the construction phase can be easily mitigated through proper management of construction activities. The contractor will be responsible for the waste disposal at the permitted location, use the quarry materials from the licensed quarries only or obtain materials only from licensed providers, prevent water and soil from pollution (fuel spills due to equipment failure, concrete spills etc.), avoid disturbance of population (noise, dust, emissions) through proper work/supplies scheduling, traffic management, and good maintenance of the construction machinery. Revision of vehicles will be required to ensure that there is no leakage of fuel and lubricating materials, all machinery will be maintained and operated such that all leaks and spills of materials will be minimized, the contractor will be required to ensure that there are sited such that all
	organize and cover material storage areas. The material storage sites will be protected from washing outduring heavy rainfalls and flooding through covering by impermeable materials; car maintenance points will not be located within 50 m of any watercourse.
	During SP implementation, warning signs will be used, and traffic will be managed around the work sites.
What types of mitigation measures are proposed?	Community health and safety will be an issue during the construction phase as residential buildings are located near the project site. The contractor will be responsible for taking specific measures to mitigate the impact on locals, including informing the affected population on the upcoming works and any temporary disruptions of municipal services, limiting working hours to daytime, limiting the speed of moving construction vehicles & machinery, minimizing noise & dust emissions, etc.
	In case renovation activities have to be undertaken in parallel with the teaching process, the staff of the school and the children will be temporarily moved Ozurgeti municipality, Daba Laituris Public. The Ministry of Education and Science (MES) and local municipality will ensure all temporary arrangements for teaching and transportation of students to the selected location.
	No major hazards are expected during the renovation works, as long as proper construction practices and safety procedures are applied. School rehabilitation activities will be undertaken preferably during summer months (non-operation period for school) to minimize hindering the teaching process and to eliminate the risk of accidents involving children.
	There are grass cover and topsoil layer on designing territory. Due to works, 517 m ³ of topsoil will be appeared. The revealed topsoil will be fully re-used for the landscaping. Before commencing the soil works, cleaning of designing territory from grass-type plants, topsoil will be removed and temporary stored.
What lessons from the previous similar	MDF has a broad experience in the implementation of reconstruction / rehabilitation for medium and large-scale buildings (including public schools and kindergartens)

projects have been incorporated into the sub-project design?	roads and streets financed by various donor organizations. Based on lessons learned from previous similar projects, design envisages not only the rehabilitation of the school, but also the improvement of heating, ventilation and fire control system, hot water supply, lighting systems and reference energy saving potential, implementation of energy efficiency improvement measures.
	The infrastructure of the school will be adapted for receiving and servicing of people with disabilities.
Have concerned communities been	The SP has been developed by the MES, together with local resource center, as a response to the current situation.
involved and have their interests and knowledge been	ESMP drafted for the SP will be made available for the beneficiaries and other interested parties and will be discussed in a consultation meeting.
adequately taken into consideration in sub- project preparation?	Information about the public consultation meeting will be announced both on the official websites of the MDF and MES, as well as on the information boards of the school and the local municipality building.
	The public discussion will be organized by MDF and MES. The public discussion will be attended by all the interested parties, including parents of the school students. Information about the exact time and place of the public consultation meeting will be announced at least 10 days before.
	In case a lockdown is introduced due to COVID or other infectious disease breakdown, conducting of a virtual consultation may be required and the details of that will be worked out in a due time.

 \Box

(C) CATEGORIZATION AND CONCLUSION

- 1. Subproject is declined
- 2. Subproject is accepted

Subproject preparation requires:

1. Completion of the Environmental and Social Management Checklist for Small Construction and Rehabilitation Activities

 \square

2. Environmental and Social Review, including development of Environmental and Social Management Plan

Social and Cultural Resource Screening of SP

	Social safeguards screening information	Yes	No		
1	Is the information related to the affiliation, ownership and land use status				
	of the sub-project site available and verifiable? (The screening cannot be X				
	completed until this is available)				
2	Will the sub-project reduce people's access to their economic resources,				
	such as land, pasture, water, public services, sites of common public use or		Х		
	other resources that they depend on?				
3	Will the sub-project result in resettlement of individuals or families or				
	require the acquisition of land (public or private, temporarily or		х		
	permanently) for its development?				
4	Will the project result in the temporary or permanent loss of crops, fruit				
	trees and household infra-structure (such as ancillary facilities, fence, canal,		х		
	granaries, outside toilets and kitchens, etc.)?				
If a	nswer to any above question (except question 1) is "Yes", then OP/BP 4.12 Inv	oluntary I	Resettlement		
is a	pplicable and mitigation measures should follow this OP/BP 4.12 and the reset	tlement P	olicy		
Fra	mework				
	Cultural resources safeguard screening information	Yes	No		
5	Will the project require excavation near any historical, archaeological or		Х		
	cultural heritage site?				
If a	nswer to question 5 is "Yes", then OP/BP 4.11 Physical Cultural Resources is a	pplicable	and possible		
cha	nce finds must be handled in accordance with OP/BP and relevant procedures	provided	in the		
Εnv	ironmental and Social Management Framework.				

Environmental and Social Management Plan

PART A: GENERAL PROJECT AND SITE INFORMATION

INSTITUTIONAL & ADMINISTRATIVE		
Country	Georgia	
Project title	INNOVATION, INCLUSION AND QUALITY PROJECT (GEORGIA I2Q PROJECT)	
Sub-Project title	Reconstruction/Rehabilitation of Vilige Naruja Public School	
Scope of site-specific activity	Rehabilitation Project of the village Naruja Public School in Ozurgeti Municipality is one of the sub-projects (SP) to be undertaken under the Innovation, Inclusion, and Quality Project (Georgia I2Q Project).	
	The SP is located in the village Naruja (Cadastral code 26.27.07.064), the area of the territory is 7,540 m ² . The rehabilitation territory is under the State ownership. The nearest residential building to the school is approximately 40 m away.	
	In accordance with the revised scheme of seismic regions of the territory of Georgia, the SP site falls in the 8-point seismic activity zone according to the MSK64 scale (Order of the Minister of Economic Development of Georgia No. 1-1/2284, October 7, 2009). Study of the structural integrity of the school building was carried out in November 2021. Recommendations on the need for building reinforcement informed development of the school rehabilitation design. In February 2023, the design passed expert examination by the accredited company Krizolit Plius LLC.	
	At present, 467 students are attending the school in one shift; among them there are 6 pupils with special educational needs, the school serves about 250-300 local households, whose children study there. During construction works, all students (includes vulnerable groups and pupils with special education needs) will have the proper access to the studding process. In case renovation activities have to be undertaken in parallel with the teaching process, the staff of the school and the children will be temporarily moved to Ozurgeti municipality, Daba Laituris Public school, distance from the SP is about 6 km.	
	At the early stage, after the rehabilitation school is selected, the school administration, together with the local resource center and parents, chooses the school where the educational process will be temporarily continues during the rehabilitation process. As mentioned above, during the construction works, the educational process will temporarily continue in the Ozurgeti municipality, Daba Laituris Public, the technical safety of the selected school is checked annually by the emergency management agency, and the school was selected according to the pre-estimated facility condition index. During the project's implementation stage, the local municipality will provide the transportation of students in coordination with the MES. The technical inspection and condition of vehicles must meet Georgian legislation. The Ministry of Education and Science (MES) and local municipality will ensure all temporary arrangements for teaching and transportation of students to the selected location, 20-25 minibuses will be allocated during school rehabilitation period. The SP doesn't involve land acquisition or physical relocation. Nor will transportation for students to be arranged by the result in economic displacement	

arrangements (WB) Implementation arrangements (Borrower) Municipal DevelopmentFund of Georgia Sareguaros Specialists: Darejan Kapanadze – Environment Davit Jijelava – Social Works supervisor: Works contractor: TBD TBD		(e.g., for formal or informal ve people with disabilities or oth		-	ool building is not adapted for
Preparatory works (fencing of the construction site, installation of temporary structures such as WCs, changing rooms for the workers, guard booth, storages for materials as well as household and hazardous waste disposal sites); Demolition of the existing boiler building and construction of the new one; Construction of the new stadium and rehabilitation the pathway within the SP territory; Rehabilitation of the external engineering networks and installation of the new ones; Installation of building for the needs of differently abled; Installation of building for the needs of differently abled; Installation of water supply, heating, ventilation and electrical networks for the building and connection of the school building to the existing municipal network of water supply, we trilation and electrical networks for the building and connection of the school building. There are several trees in the school yard. According to new design, there is no necessity to cut the existing plants because part of the territory allocated for the construction of the school territory allocated for the construction site, stopal will be generated. It will be temporarily stored in the school territory (on the construction site) in accordance with the requirements stipulated of the territory reclamation. Institutional arrangements (WB) Task Team Leader Safeguards Specialists: Darejan Kapanadze – <i>Environment</i> Davit Jijelava – <i>Social</i> Implementation arrangements (Borrower) Implementing entity: Works supervisor: Municipal DevelopmentFund of SL. Spain		the public potable water network. As for the disposal of local wastewater, village Naruja population uses simple earth or concrete pits, which serve as septic. These facilities are located underground and do not cause insanitariness and environmental			
structures such as WCs, changing rooms for the workers, guard booth, storages for materials as well as household and hazardous waste disposal sites); • Demolition of the existing boiler building and construction of the new one; • Construction of the new stadium and rehabilitation the pathway within the SP territory; • Rehabilitation of the external engineering networks and installation of the new ones; • Installation of fire alarm and firefighting systems; • Adaptation of building for the needs of differently abled; • Installation of water supply, heating, ventilation and electrical networks for the building and connection of the school building. • Narangement of wastewater biological treatment device/unit; • Upgrade of the territory around school building. There are several trees in the school yard. According to new design, there is no necessity to cut the existing plants because part of the territory allocated for the construction of the school territory (on the construction site) in accordance with the requirements stipulated of the technical regulations approved by the Resolution N424 of the Government of Georgia of December 31, 2013, on the Removal, Storage, Use, and Reclamation of Topsoil, after construction, topsoil will be fully used for project purposes, for school territory reclamation. Institutional arrangements (WB) Task Team Leader Safeguards Specialists: Shiro Nakata Davit Jijelava – Social Implementation arrangements (Borrower) Implementing entity: Works supervisor: Works contr		The SP foresees the implement	ntation of t	he following w	vorks:
necessity to cut the existing plants because part of the territory allocated for the construction of the new stadium is free from trees.Due to construction works, 517 m³ topsoil will be generated. It will be temporarily stored in the school territory (on the construction site) in accordance with the requirements stipulated of the technical regulations approved by the Resolution N424 of the Government of Georgia of December 31, 2013, on the Removal, Storage, Use, and Reclamation of Topsoil, after construction, topsoil will be fully used for project purposes, for school territory reclamation.Institutional arrangements (WB)Task Team Leader Shiro NakataSafeguards Specialists: Darejan Kapanadze – Environment Davit Jijelava – SocialImplementation arrangements (Borrower)Implementing entity:Works supervisor: Company Eptisa Servicios de Ingenieria GeorgiaWorks contractor: TBD		 structures such as WCs, changing rooms for the workers, guard booth, storage for materials as well as household and hazardous waste disposal sites); Demolition of the existing boiler building and construction of the new one; Construction of the new stadium and rehabilitation the pathway within the SI territory; Rehabilitation of the external engineering networks and installation of the new ones; Installation of fire alarm and firefighting systems; Adaptation of building for the needs of differently abled; Installation of water supply, heating, ventilation and electrical networks for the building and connection of the school building to the existing municipal network of water supply. Arrangement of wastewater biological treatment device/unit; 			vorkers, guard booth, storages s waste disposal sites); instruction of the new one; on the pathway within the SP rks and installation of the new ; y abled; and electrical networks for ig to the existing municipal
stored in the school territory (on the construction site) in accordance with the requirements stipulated of the technical regulations approved by the Resolution N424 of the Government of Georgia of December 31, 2013, on the Removal, Storage, Use, and Reclamation of Topsoil, after construction, topsoil will be fully used for project purposes, for school territory reclamation.Institutional arrangements (WB)Task Team Leader Shiro NakataSafeguards Specialists: Darejan Kapanadze - Environment Davit Jijelava - SocialImplementation arrangements (Borrower)Implementing entity: Municipal DevelopmentFund of GeorgiaWorks supervisor: Servicios de Ingenieria S.L. Spain		necessity to cut the existing plants because part of the territory allocated for the			
arrangements (WB) Implementation arrangements (Borrower) Municipal DevelopmentFund of Georgia Sareguaros Specialists: Darejan Kapanadze – Environment Davit Jijelava – Social Works supervisor: Works contractor: TBD TBD		stored in the school territo requirements stipulated of t N424 of the Government of G Use, and Reclamation of Top	ry (on the he technic eorgia of D psoil, after	construction al regulations ecember 31, 20 construction,	site) in accordance with the approved by the Resolution 013, on the Removal, Storage,
Implementation arrangements (Borrower)Implementing entity:Works supervisor:Works contractor:DevelopmentFund of GeorgiaServicios de Ingenieria S.L. SpainTBD	Institutional arrangements (WB)			Darejan Kap	panadze – Environment
arrangements Implementing entity: Works supervisor: Works contractor: (Borrower) Municipal Company Eptisa TBD DevelopmentFund of Servicios de Ingenieria Georgia Georgia S.L. Spain Servicios de Ingenieria				Da	avit Jijelava – Social
SITE DESCRIPTION	Implementation arrangements (Borrower)	Municipal DevelopmentFund of	Compa Servicios	any Eptisa de Ingenieria	
	SITE DESCRIPTION				

	Village Newsie, Dublic school
Name of institution	Village Naruja Public school
whose premises are to be rehabilitated	
Address and site	Village Nervie
location of institution	Village Naruja Tel: 577931103
whose premises are to	Email: skolanaruja@gmail.com
be rehabilitated	The level detting of each of the Chair of each in
Who owns the land?	The land plot is under the State ownership
Who uses the land	
(formal/informal)?	
Description of physical and natural environment, and of the socio-economic	Ozurgeti municipality is located on the territory of western Georgia. Its area is 643.07 km2. Municipality is bordered on the west by the Black Sea, on the south by the Adjara-Guria ridge, the Choloki River and the Autonomous Republic of Adjara; In the east - Chokhatauri, and in the north - Lanchkhuti municipalities.
context around the site	The area of the municipality is covered with rivers and valleys, the rivers belong to the Black Sea basin. The highest points of the municipality's territory are in the south- eastern part of its border. Here are the highest peaks of the municipality: Mount Sakornia (2,756 m) and Gunitisavi (2,132 m).
	The population is 84,126. The vast majority of the population is Orthodox Christian, a small part is Muslim, and there are small groups of members of other religious denominations living in the municipality. There are 73 settlements in the municipality. Density - 98.58 males per km ² .
	According to the schematic map of the geomorphological zoning of Georgia, the survey area belongs to the accumulative-eroded terraced terrain created by tertiary precipitation in the foothill belt of Guria and Imereti. The school itself is located on almost horizontal, upper flood-plain terrace of Natanebi River.
	According to the geological engineering zoning of Georgia, the survey area belongs to the semi-rocky and plastic, marine, molasse deposits' region of the Neogene age of the western immersion zone of the Georgia belt.
	According to the hydrogeological zoning of Georgia, the survey area belongs to the hydrogeological region of Guria artesian basin porous and fractured waters of the hydrogeological district of the Georgia belt artesian basins.
	According to the data of the nearest meteorological station (Natanebi) the climatic conditions within the survey area are as follows: Average annual air temperature $+13.6^{\circ}$ C; for the coldest month - January average monthly temperature is $+4.8^{\circ}$ C; for the hottest month - August $+22.4^{\circ}$ C; the absolute minimum temperature is -19° C; the absolute maximum temperature is $+41.0^{\circ}$ C.
	In case renovation activities have to be undertaken in parallel with the teaching process, the staff of the school and the children will be temporarily moved to Ozurgeti municipality, Daba Laituris Public School. MES will ensure all temporary arrangements for teaching and transportation of students to the selected locations.
Locations and distance for material sourcing,	The nearest legal landfill for non-hazardous waste near the SP area is approximately 10 km away located in village Meria.
especially aggregates, water, stones?	Distance to the nearest licensed borrow pit on the river Natanebi near village Meria

	is approximately 10 km away from the SP.
LEGISLATION	
National & local legislation & permits that apply to project activity	I2Q Project implemented in accordance with the World Bank's safeguard policy OP/BP 4.01 - Environmental Assessment. Based on this policy, present subproject is classified as environmental category "B" and the present ESMP is developed for rehabilitation works. According to the principles of OP/BP 4.01 and Environmental and Social Management Framework (ESMF) of I2Q Project.
	Under the Georgian legislation, School rehabilitation does not require assessment of an environmental impact and issuance of an Environmental Decision. However, with the national regulation system:
	 (i) Construction materials must be obtained from licensed providers, (ii) If the Contractor wants to open a quarry, an appropriate license must be obtained from the National Agency of Minerals Resources under the Ministry of Economy and Sustainable Development; (iii) Suppose over 200 tons of non-hazardous waste or over 1000 tons of inert materials or over 120 kg of hazardous waste is generated annually due to the contractor's activities. In that case, the contractor shall prepare and obtain approval of the Ministry of Environmental Protection and Agriculture (MoEPA) on the Waste Management Plan, prepare the report on waste inventory and appoint an environmental manager, whose identity information should be submitted to the MoEPA following the requirements of the Waste Management Code. (iv) Construction waste should be disposed at the official landfill based on the agreement with the Solid Waste Management Company or placed at the preselected site officially agreed with local self-government (v) The topsoil shall be removed and stored in accordance with the requirements stipulated in the Resolution N424 of the Government of Georgia of December 31,
GRIEVANCE REDRESS M	2013, on the Removal, Storage, Use, and Reclamation of Topsoil.

A grievance redress mechanism (GRM) will be available to allow project-affected people (PAP) appealing any action or decision on which they disagree.

PAPs will be informed about the available GRM during public consultations and through distributing of brochures prior to commencement of works. In addition, an announcement with relevant information will be displayed on the information boards in the lobbies of buildings of local municipality. APs will be fully informed of their rights and of the procedures for addressing complaints either verbally or in writing during precontraction, construction, and operation periods. Care will always be taken to prevent grievances rather than going through a redress process.

Received grievances will be lodged to the Ministry of Education and Science of Georgia (MES) and to the MDF. As for grievance monitoring MES and MDF registers, all received compliances, comments, and how the compliance will be addressed. During public consultations, the local population will be informed about the grievance redress process and received information about contact persons.

The contact person from the MES is Marine Zhvania (Tel: +995 577 27 88 41, <u>marina.zhvania@iiq.gov.ge</u>, 0102 Tbilisi, Dimitri Uznadze N 52);

The contact person from the MDF is David Arsenashvili (Tel: +599 019 183, <u>feedback@mdf.org.ge</u>, 150 Davit Aghmashenebeli ave., 4th floor, 0112 Tbilisi, Georgia)

PUBLIC CONSULTATION			
Identify when / where the public consultation process will take placeInformation about the public consultation meeting will be announced both official websites of the MDF and MES, as well as on the information boards school and local municipality building.			
	The public discussion will be organized by MDF and MES. The public discussion will be attended by all interested parties, including parents of the school students. Information about the exact time and place of the public consultation meeting will be announced at least 10 days before.		
	In case a lockdown is introduced due to COVID or other infectious disease breakdown, conducting of a virtual consultation may be required and the details of that will be worked out in a due time.		
	Records of the public consultation process will be attached to the present ESMP.		
ATTACHMENTS			
Attachment 1: Ortho Pho	oto		
Attachment 2: General Pl	lan		
Attachment 3: Topo Plan			
Attachment 4: Cadastral	Attachment 4: Cadastral Information		
Attachment 5: Cadastral Plan			
Attachment 6: Site photos			
Attachment 7: Design drawings (3D visualization etc.)			
Attachment 8: Minutes of public consultation on the draft ESMP (to be provided by MDF)			
Attachment 9: Agreements/licenses (to be provided by contractor)			

PART B: SAFEGUARDS INFORMATION

ENVIRONMENTAL /SOCIA	ENVIRONMENTAL /SOCIAL SCREENING				
Will the site activity	Activity/Issue	Status	Triggered Actions		
include/involve	1. Rehabilitation	Yes []No	If yes, see Section A below		
any of the following?	2. New construction	[]Yes No	If yes, see Section A below		
	3. Individual wastewater treatment system	Yes [] No	If yes, see Section B below		
	4. Historic building(s) and districts	[]Yes No	If yes, see Section C below		
	5. Acquisition of land ¹	[]Yes No	If yes, see Section D below		
	6. Impacts on land and property use	[]Yes No	If yes, see Section E below		
	7. Hazardous or toxic materials ²	[]Yes No	If yes, see Section F below		
	8. Impacts on forests and/or protected areas	[]Yes No	If yes, see Section G below		
	 Handling / management of medical waste 	[]Yes No	If yes, see Section H below		
	10. Traffic and pedestrian safety	Yes []No	If yes, see Section I below		
	11. Community and labor health and safety	Yes [] No	If yes, see Section J below		

¹ Land acquisitions includes displacement of people, change of livelihood encroachment on private property this is to land that is purchased/transferred and affects people who are living and/or squatters and/or operate a business (kiosks) on land that is being acquired.

² Toxic / hazardous material includes but is not limited to asbestos, lead-containing and other toxic paints, noxious solvents, etc.

PART C: MITIGATION MEASURES

ACTIVITY	PARAMETER	MITIGATION MEASURES CHECKLIST
0. General Conditions	Notification and Worker Safety	 (a) Obtain all legally required permits for construction, extraction, natural construction materials, disposal of waste, and others as relevant. (b) Ensure the supply of personal protective equipment to stall and personnel following good international practice (always hardhats, as needed masks and safety glasses, harnesses, and safety boots), and control its use. (c) Workers' PPE will comply with international good practice (always hardhats, as needed masks and safety glasses, harnesses and safety boots) (d) Signpost worksites to inform workers of key rules and regulations to follow. (e) Put up information on the company undertaking works at each worksite and provide contact information.
	Air Quality	 (a) Keep demolition debris in a controlled area and spray with water to reduce debris dust. (b) Suppress during pneumatic drilling/wall destruction by ongoing water spraying and/or installing dust screen enclosures at the site. (c) Keep the surrounding environment (sidewalks, roads) free of debris to minimize dust. (d) There will be no open burning of construction / waste material at the site. (e) There will be no excessive idling of construction vehicles at sites. (f) Truck loads should be confinement and protected with lining.
A. General Rehabilitation and /or Construction	Noise	 (a) Limit construction noise to daytime working hours. (b) During operations, the engine covers of generators, close air compressors, and other powered mechanical equipment, and place equipment as far away from residential areas as possible (c) The maximum allowed speed should be restricted;
Activities	Water Quality	 (a) Establish appropriate erosion and sediment control measures such as hay bales and/or silt fences to prevent sediment from moving off-site and causing excessive turbidity in nearby streams and rivers. (b) Wash construction vehicles and machinery only in designated areas where runoff will not pollute natural surface water bodies; (c) Lubricants, fuel and solvents should be stored and used for servicing machinery exclusively in the designated sites, with adequate lining of the ground and confinement of possible operation and emergency spills. Spill containment materials (sorbents, sand, sawing, chips etc.) should be available on construction site.
	Waste management	(a) Minimize the amount of generated waste to the extent possible.

		 (b) Separate various types of generated waste and re-use / recycle relevant types of waste to the possible extent. (c) Allocate sites for temporary on-site storage of various types of waste. Do not allow the accumulation of excessive amounts of waste on-site. (d) Obtain formal arrangements with municipal authorities to dispose of household waste and final placement of excess material (inert construction waste).
		(e) Make timely arrangements for the disposal or hand-over of hazardous waste to licensed
		 companies. (a) Use existing plants, quarries, or borrow pits with appropriate official approval or valid operating license.
	Material supply	 (b) Obtain licenses for any new quarries and/or borrowing areas if their operation is required. (c) Reinstate used sections of quarries and/or borrowing areas as extraction proceeds on or properly closed quarries if extraction completed and license expired.
		(d) Haul materials in off-peak traffic hours.(e) Place speed regulating, diverting, and warning signs for traffic as appropriate.
B. Individual wastewater		 (a) Ensure that the approach of handling sanitary wastes and wastewater and the design of the treatment system is approved by relevant authorities;
treatment system	Water Quality	(b) Ensure that before discharging into receiving waters, effluents from individual wastewater systems are treated in order to meet the minimal quality criteria set out by national guidelines on effluent quality and wastewater treatment
	,	(c) Undertake monitoring of newly established wastewater treatment systems and report to Employer on the monitoring outcome
		(d) Wash construction vehicles and machinery only in designated areas where runoff will not pollute natural surface water bodies.
J. Community and labor health and safety		 (a) Topsoil should be stripped before starting of earthworks. (b) Proper topsoil storage practice should be applied to ensure to maintain physical-chemical and biological activity of the soil; Temporary protective silt fencing should be erected to avoid erosion (wash down);
	Earthworks	(c) Stored topsoil should be used for reinstatement and landscaping.(d) Topsoil from the sites, which will not be reinstated to the initial conditions will be distributed carefully on the surrounding area.
		(e) Topsoil will be reinstated separately from subsoil, with care taken to avoid mixing of the materials. The topsoil reinstatement will be sufficient to restore the fertile depth to the initial conditions as judged by the topsoil strip during visual observation and comparison of the

	 reinstated site and adjacent land. When replacing the topsoil Contractor will program the works such that the areas furthest away from the stockpiles are reinstated first with reinstatement getting progressively closer to the stockpiles, thus reducing the number of vehicle movements over the reinstated topsoil. The reinstated topsoil will then be harrowed, where practical, to protect the stability and promote vegetative growth. (f) In case chance find is encountered in the course of earth works, the contractor must immediately stop any physical activity on site and informs the MDF. The MDF promptly notifies the Ministry of Culture and Monument Protection, which takes over responsibility for the following course of action. Works may resume only upon receipt of written permission from the Ministry of Culture and Monument Protection.
Public relationship management	 (a) Assign a local liaison person within the Contractor's team to communicate with and receive requests/ complaints from the local population. (b) Consult local communities to identify and proactively manage potential conflicts between an external workforce and local people. (c) Raise local community awareness about sexually transmitted disease risks associated with an external workforce and include local communities in awareness activities. (d) Inform the population about construction and work schedules, interruption of services, traffic detour routes and provisional bus routes, blasting, and demolition, as appropriate. (e) Limit construction activities at night. When necessary, ensure that night work is carefully scheduled, and the community is adequately informed about taking essential measures. (f) At least five days in advance of any service interruption (including water, electricity, telephone, bus routes), advise the community through postings at the worksite, at bus stops, and in affected homes/businesses. (g) Address concerns raised through Grievance Redress Mechanism established by the Employer within the designated timeline within the scope of Contractor's liability. (h) To the extent possible, do not locate work camps close to local communities. (i) Undertake siting and operation of worker camps in consultation with neighboring communities.


PART D: MONITORING PLAN

Activity	What (Is the parameter to be monitored?)	Where (Is the parameter to be monitored?)	How (Is the parameter to be monitored?)	When (Define the frequency / or continuous?)	Why (Is the parameter being monitored?)	Who (Is responsible for monitoring?)
		CONSTRU	JCTION PHASE	1	1	1
Supply with construction materials	Purchase of construction materials from the officially registered suppliers	In the supplier's office or warehouse	Verification of documents	During the conclusion of the supply contracts	To ensure technical reliability and safety of infrastructure	MDF, Construction supervisor
Transportation of construction materials and waste Movement of construction machinery	Vehicles and machinery are kept in standard technical condition; Truck loads are confined and protected with lining; Established hours and routes of transportation are respected	Construction site	Inspection	Unannounced inspections during work hours and beyond	Limit pollution of soil and air from emissions; Limit nuisance to local communities from noise and vibration; Minimize traffic disruption.	MDF, Construction supervisor, Traffic Police
Earthworks	Temporary storage of excavated material in the pre-defined and agreed upon locations; Backfilling of the excavated material and/or its disposal to the formally designated locations; In case of chance finds immediate suspension of works, notification of the Ministry of Culture and Monument Protection, and resumption of works exclusively upon formal consent of the Ministry. Topsoil is striped before starting of the earthworks; Proper topsoil storage practice is applied;	Construction site	Inspection	In the course of earth works;	Prevent pollution of the construction site and its surroundings with construction waste; Prevent damage and loss of physical cultural resources; Prevent topsoil losses.	MDF, Construction supervisor

	Temporary protective silt fencing is erected; Striped topsoil is used for reinstatement and landscaping.					
Sourcing of the natural construction material	Purchase of material from the existing suppliers if feasible; Obtaining of extraction license by the works contract and strict compliance with the license conditions; Terracing of the borrow area, backfilling to the exploited areas of the borrow site, and landscape harmonization; Excavation of river gravel and sand from outside of the water stream, arrangement of protective barriers of gravel between excavation area and the water stream, and no entry of machinery into the water stream.	Borrowing areas	Inspection of documents Inspection of works	In the course of material extraction	Limiting erosion of slopes and degradation of ecosystems and landscapes; Limiting erosion of riverbanks, water pollution with suspended particles, and disruption of aquatic life.	MDF, Construction supervisor
Generation of construction waste	The temporary storage of construction waste in specially allocated areas; Timely disposal of waste to the formally designated locations	Construction site; Waste disposal site	Inspection	Periodically during construction and upon complaints	Prevent pollution of the construction site and nearby area with solid waste	MDF, Construction supervisor
Traffic disruption and limitation of pedestrian access	Installation of traffic limitation/diversion signage; Storage of construction materials and temporary placement of construction waste in a way preventing congestion of access roads and project area	At and around the construction site	Inspection	In the course of construction works	Prevent traffic accidents; Limit nuisance to residents	MDF, Construction supervisor
Workers' health and safety	Provision of uniforms and safety gear to workers; Provision of potable water and lavatories for men and women at worksite; Informing of workers and personnel on	Construction site	Inspection	Unannounced inspections in the course of work	The limited occurrence of on-the-job accidents and emergencies	MDF, Construction supervisor

	the personal safety rules and instructions for operating machinery/equipment, and strict compliance with these rules/instructions; Adoption and adherence to plan for preventing spread of COVID-19 infection and action in response to the possible outbreak.					
Works within settlement	Informing affecting population on the upcoming works and any temporary disruptions of municipal service provision that may occur during works; Observance of the established working hours during daytime, minimizing noise and dust emissions, limiting speed of moving construction vehicles and machinery.	Construction site	Inspection	Recurrent	Ensure the safety of residents and minimize nuisance	MDF, Construction supervisor
		OPERA	TION PHASE			
Generation of waste from maintenance of rehabilitated school	Proper management of solid waste	School territory	Inspection	Throughout operation of the school	Prevent pollution with solid waste	MES through the school administration
Operation of sewage biological treatment unit	Providing regular maintenance and timely repair, once required, to the biological treatment unit provided for the school building	School territory	Inspection	During operation of facility	Prevent pollution of surface and ground water with untreated sewage	MES

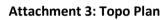
Attachment 1: Ortho Photo

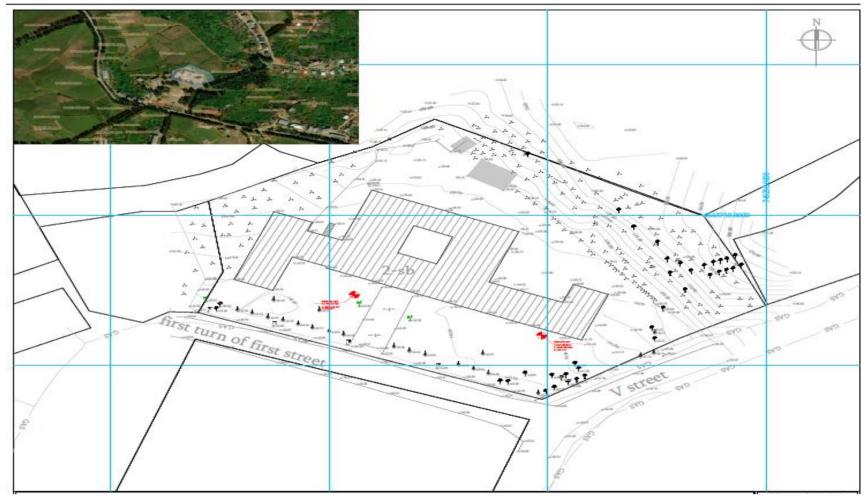


••

Attachment 2: General Plan









مېر سکوبانچارونا (بلغۇمۇر يا (بلغۇمۇر) يېر سکوبانچارونا (بلغۇمۇر) مېر

ამონაწერი საჯარო რეესგრიღან

განცხალების რეგისტრაცია	მომწალების თარიღი
N 892017170871 - 04/12/2017 15:07:00	06/12/2017 12:49:44

საკუთრების განყოფილება

მონა	სექგორი	კვარგალი	ნაკვეთი	ნაკვეთის საკუთრების გიპი:საკუთრება
ომურგეთი	ნარუჯა			ნაკვეთის დანიშნულება: არასასოფლო სამეურნეო
26 მისამართი: მ ე	27 ნიციპალიგეტი	07 იომერგეთი, დ	064 აბა ნარუია	ლაშუსგებული ფართობი: 7540.00 კვ.მ. ნაკვეთის წინა ნომერი:26.27.02.726; შენობა-ნაგებობის ჩამონათვალი:N1 განაშენიანების ფართი 1729,7 კვ.მ. საერთო ფართი 2468,2 კვ.მ. სართულიანობა 2. N2 განაშენიანების ფართი 54 კვ.მ. სართულიანობა 1.

მესაკუთრის განყოფილება

განცხაღების რეგისტრაცია : ნომერი 262007000222 🛛 , თარიღი 09/02/2007

უფლების დამადასგურებელი დოკუმენგი:

ბრძანება N1/4-102, ღამოწმების თარიღი:26/06/2013, სახელმწიფო ქონების ეროვნული სააგენგო

მომართვა N13, ღამოწმების თარიღი:12/01/2007, საქართველოს ეკონომიკური განვითარების სამინისგროს ომურგეთის სახელმწიფო ქონების აღრიცხვისა ღა პრივაგიმების სამმართველო

მესაკუთრეები: სახელმწიფო

მესაკუთრე: სახელმწიფო აღწერა:

საგალასახალო გირავნობა:

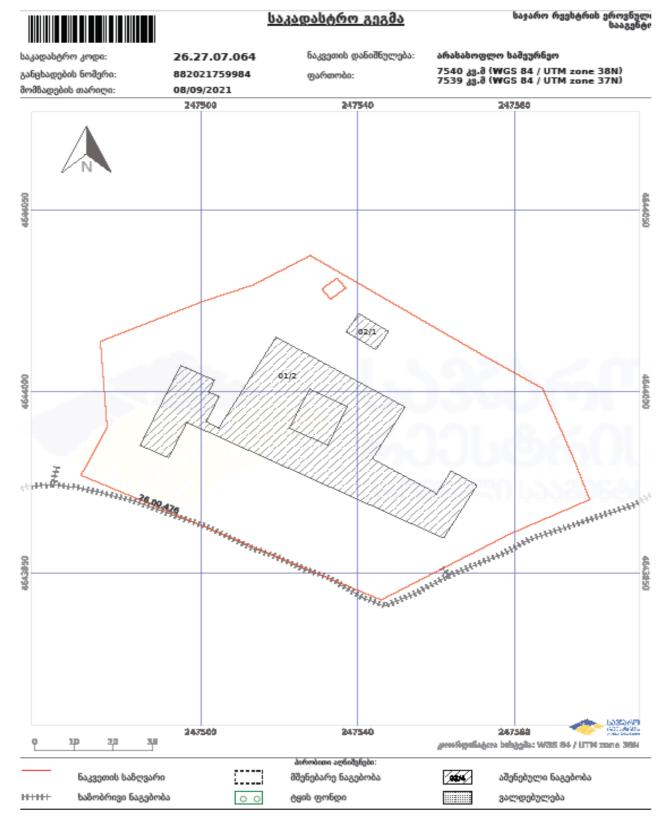
იპოთეკა

რეგისტრირებული არ არის

სარგებლობა

გვერლი: 1(2)


Attachment 5: Cadastral Plan



Attachment 6: Site photos



Attachment 7: Design drawings (3D visualization etc.)



RENDER 3

26

